Arches on the Kentucky Arch Trail

Name: Natural Bridge Span = 57 ft, Clearance = 37 ft Coordinates: 38.378019, 83.126183 Location: Carter Caves State Park, Carter County Trail name: Natural Bridge Trail (0.5 miles) Trailhead: Visitor Center Comments: Easy hike	Name: Natural Bridge Span = 77 ft, Clearance = 31 ft Coordinates: 37.773183, 83.685581 Location: Natural Bridge State Park, Powell County Trail name: Natural Bridge Trail (0.5 miles) Trailhead: Hwy 11 Comments: Difficult hike (because it's all uphill)	Name: Rock Bridge Span = 60 ft Coordinates: 37.76963, 83.561095 Location: Red River Gorge Geological Area, Wolfe County Trail name: Rock Bridge Trail #207 (1.5 miles) Trailhead: Rock Bridge Rd Comments: Moderately difficult hike	Name: Wagon Arch Span = 34 ft, Clearance = 14 ft Coordinates: 36.670399, 84.518256 Location: Big South Fork NRRA Trail name: none Trailhead: Hwy 742 Comments: Parking available across the road from arch
Name: Bat Cave Arch Span = 32 ft Coordinates: 38.378412, 83.127808 Location: Carter Caves State Park, Carter County Trail name: Natural Bridge Trail (0.6 miles) Trailhead: Visitor Center Comments: Continue hiking past Natural Bridge	Name: Hensen's Arch Span = 11 ft, Clearance = 8 ft Coordinates: 37.777223, 83.674449 Location: Natural Bridge State Park, Powell County Trail name: Hensen's Arch Trail (0.3 miles) Treailhead: Whittleton Campground (behind restrooms) Comments: Easy hike	Name: Pretty House Arch Span = 44 ft, Clearance = 16 ft Coordinates: 37.509697, 83.938117 Location: Daniel Boone National Forest, Jackson County Trail name: unnamed (0.7 miles) Trailhead: Wind Cave Rd Comments: Easy to difficult hike	Name: Split Bow Span = 52 ft, Clearance = 32 ft Coordiantes: 36.628347, 84.523097 Location: Big South Fork NRRA, McCreary County Tail name: Split Bow Trail Trailhead: Deep Valley Rd Comments: Easy hike
Name: Fern Bridge Span = 98 ft, Clearance = 48 ft Coordinates: 38.371595, 83.115007 Location: Carter Caves State Park, Carter County Trail name: Three Bridges Trail (3.6 mile loop) Tailhead: Cave Branch Rd Comments: Moderately difficult hike	Name: Whittleton Arch Span = 85 ft, Clearance = 27 ft Coordinates: 37.78249, 83.661997 Location: Red River Gorge Geological Area, Powell County Trail name: Whittleton Branch #216 and Arch #217 Trails (1.0 miles) Trailhead: Whittleton Campground Comments: Easy to moderately difficult hike	Name: Eagle Arch Span = 40 ft Coordinates: 37.081369, 82.798600 Location: Letcher County Trail name: Pine Mountain Trail (1 mile) Tailhead: Hwy 119 and Tower Rd Comments: Moderately difficult hike	Name: Koger Arch Span = 99 ft, Clearance 15 ft Coordinates: 36.698078, 84.561402 Location: Daniel Boone National Forest, McCreary County Trail name: Koger Arch Trail #633 (0.5 miles) Trailhead: Beech Grove Rd Comments: Easy hike



Name: Raven Bridge Span = 42 ft, Clearance = 19 ft Coordinates: 38.367978, 83.117555 Location: Carter Caves State Park, Carter County Trail name: Three Bridges Trail (3.6 miles) or Raven Bridge Trail (0.6 miles) Trailhead: Cave Branch Rd or Caveland Dr Comments: Moderately difficult hike or easy hike depending on the trail Name: Smoky Bridge Span = 40 ft, Clearance = 42 ft

Name: Indian Arch Span = 36 ft, Clearance = 6 ft Coordinates: 37.843008, 83.615961 Location: Red River Gorge Geological Area, Menifee County Trail name: Sheltowee Trace (1.3 miles) Trailhead: Hwy 715 (Sky Bridge Rd) Comments: Moderate to difficult hike Name: **Princess Arch**

Span = 32 ft, Clearance = 14 ft

Trailhead: Chimney Top Rd

Comments: Easy hike

Coordinates: 37.827279, 83.619521

Coordinates: 37.787325, 83.624512

Trail name: Princess Arch Trail # 233 (0.25 miles)

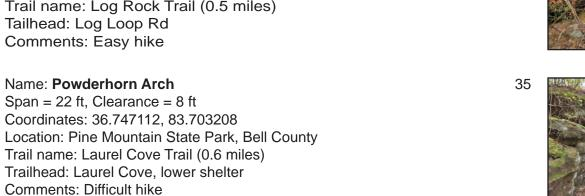
Location: Red River Gorge Geological Area, Wolfe County

Location: Kingdom Come State Park, Harlan County Trail name: Log Rock Trail (0.5 miles) Tailhead: Log Loop Rd Comments: Easy hike Name: Powderhorn Arch Span = 22 ft, Clearance = 8 ft Coordinates: 36.747112, 83.703208 Location: Pine Mountain State Park, Bell County Trail name: Laurel Cove Trail (0.6 miles) Trailhead: Laurel Cove, lower shelter

Name: Log Rock

Span = 78 ft, Clearance 7ft


Coordinates: 36.990548, 82.981862





Trail name: none Trailhead: Hickory Knob Church Rd Comments: Easy walk Name: Gobblers Arch Span = 13 ft, Clearance 8 ft Coordinates: 36.630265, 84.709061 Location: Daniel Boone National Forest, McCreary County Trail name: Gobblers Arch Trail #636 (0.5 miles) Trailhead: Forest Service Rd 6105 Comments: Easy hike

Location: Daniel Boone National Forest, McCreary County



Name: **Shangra La** Span = 8 ft, Clearance = 5 ft Coordinates: 38.367777, 83.132165 Location: Carter Caves State Park, Carter County Trail name: 4Cs Trail (0.2 miles) Trailhead: Smokey Lake Ln Comments: Easy hike Name: Cascade Bridge Span = 87 ft, Clearance = 26 ft Coordinates: 38.352174, 83.110743

Location: Carter Caves State Park, Carter County

Trail name: Box Canyon Trail (0.8 mile loop)

Location: Carter Caves State Park, Carter County

Trailhead: Cave Branch Rd or Smokey Lake Ln

Trail name: Three Bridges Trail (3.6 miles or 0.1 mile)

Comments: Moderately difficult or easy hike depending on the trail

Coordinates: 38.368521, 83.125084



Name: **Hidden Arch** Span = 4.7 ft, Clearance = 4.6 ft Coordinates: 37.788348, 83.64016 Location: Red River Gorge Geological Area, Wolfe County Trail name: Hidden Arch Trail #208 (1.25 miles) Trailhead: Koomer Ridge Trail, Hwy 15 Comments: Easy to moderately difficult hike Name: Silvermine Arch Span = 76 ft, Clearance = 10 ft

Name: Bear Rock and Lighthouse Arches Span = 22 ft, Span = 9 ft, Clearance = 13 ft Coordinates: 36.747112, 83.703208 Location: Pine Mountain State Park, Bell County Trail name: Longhunter Trail (0.1 miles) Trailhead: State Park Rd, upper shelter Comments: Easy hike Name: Short Creek Natural Bridge Span = 35 ft, Clearance = 7 ft



Name: **Buffalo Arch** Span = 81 ft, Clearance 21 ft Coordinates: 36.603633, 84.763792 Location: Daniel Boone National Forest, McCreary County Trail name: Buffalo Arch Trail #634A (0.25 miles) Trailhead: Forest Service Rd 6306 Comments: Easy hike



Trailhead: Hwy 209 Comments: Moderately difficult hike Name: Carrington Arch Span = 48 ft, Clearance = 20 ft Coordinates: 38.02593, 83.598611 Location: Daniel Boone National Forest, Bath County Trail name: Sheltowee Trace (1.0 miles)

Trailhead: Koomer Ridge Trail, Hwy 15 Comments: Moderately difficulat hike Name: **Sky Bridge** Span = 71 ft, Clearance = 33 ft; Span = 18 ft, Clearance = 6 ft Coordinates: 37.818855, 83.578952 Location: Red River Gorge Geological Area, Wolfe County Trail name: Sky Bridge Trail #214 (0.5 miles) Trailhead: Forest Service Rd 245

Location: Red River Gorge Geological Area, Wolfe County

Trail name: Silvermine Arch Trail #225 (1.25 miles)

Trail name: Whistling Arch Trail #234 (0.25 miles)

Coordinates: 37.150141, 84.431587 Location: Stab, KY; Pulaski County Trail name: unnamed (0.1 miles) Trailhead: Short Creek Rd Comments: Easy hike (walk up road a few feet, take trail to the right, follow into cave) Name: **Natural Arch** Span = 110 ft, Clearance 50 ft Coordinates: 36.845521, 84.511955

Name: Creelsboro Bridge Span = 97 ft, Clearance 36 ft Coordinates: 36.884925, 85.236297 Location: Creelsboro, Ky Trail name: unnamed trail (0.05 miles) Trailhead: Comments: Easy walk Name: **Apex Arch** Span = 58 ft, Clearance 27 ft

Coordinates: 37.098109, 87.335594

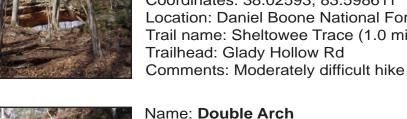
Trail name: unnamed trail (0.5 miles)

Location: Apex, Ky

Name: **Hickory Knob Arch**

Span = 23 ft, Clearance = 15 ft

Coordinates: 36.676171, 84.639642



Comments: Easy hike Name: Whistling Arch Span = 11 ft, Clearance = 6 ft Coordinates: 37.809826, 83.592048

Trailhead: Hwy 715

Location: Red River Gorge Geological Area, Wolfe County

Trailhead: Highway 927 Comments: Easy hike Name: Yahoo Arch Span = 67 ft, Clearance 16 ft Coordinates: 36.768209, 84.51267 Location: Daniel Boone National Forest, McCreary County Trail name: Yahoo Arch Trail #602 (2.0 miles) Trailhead: Highway 700

Location: Daniel Boone National Forest, McCreary County

Trail name: Natural Arch Trail #510 (1.0 miles)

Trailhead: Comments: Easy hike Name: Jones-Keeney Natural Bridge Span = 25 ft, Clearance 5 ft Coordinates: 37.142602, 87.751548 Location: Jones-Keeney Wildlife Management Area Trail name: unnamed trail (0.25 miles) Trailhead: Comments: Easy hike

Comments: Moderately difficult hike Name: Gray's Arch Span = 76 ft, Clearance = 54 ft Coordinates: 37.817042, 83.658145 Location: Red River Gorge Geological Area, Powell County

Trailhead: Tunnel Ridge Rd

Comments: Moderately difficult hike

Span = 27 ft, Clearance = 12 ft

Trailhead: Tunnel Ridge Rd

Coordinates: 37.837502, 83.683991

Location: Red River Gorge Geological Area, Powell County

Trail name: Double Arch Trail #201 (2.25 miles)

Trail name: Gray's Arch #205 and Rough #221 Trails (2.2 miles)

20

Comments: Easy hike Name: Angel Windows Span = 6 ft, Clearance = 7 ft; Span = 4 ft, Clearance = 5 ft Coordinates: 37.799816, 83.592775 Location: Red River Gorge Geological Area, Wolfe County Trail name: Angel Windows Trail #218 (0.25 miles) Trailhead: Hwy 715 Comments: Easy hike

Comments: Moderately difficult hike Name: Markers Arch Span = 42 ft, Clearance 9 ft Coordinates: 36.760479, 84.508903 Location: Daniel Boone National Forest, McCreary County Trail name: Markers Arch Trail #603 (0.5 miles) Trailhead: Highway 700

Comments: Easy hike

Name: Mantle Rock Natural Arch Span = 165 ft, Clearance 19 ft Coordinates: 37.356326, 88.427039 Location: Mantle Rock Nature Preserve Trail name: Trail of Tears and Mantle Rock Trail Loop (2.8 miles) Trailhead: Comments: Moderately difficult hike